Complimentary Guide to Enjoy the Colorado River





Known as America's 'Nile', the Colorado River is the most important river in the Southwest. Yuma was the only practical crossing point on the lower Colorado River which made Yuma a strategic transportation hub. For many years, ferries provided a way to safely cross the River and riverboats operated out of Yuma bringing supplies and travelers to Yuma.

Today, the Lower Colorado River area is a mecca for water enthusiasts. Fishing, swimming, canoeing, tubing, kayaking, are some of the ways to enjoy this stretch of the river. Birdwatching is abundant and the beaches and parks are great for family fun.

Please enjoy your time on the river and leave it clean for the next person!

Imperial Dam

From intersection of Interstate 8 and 4th Ave, head NorthEast on **Imperial Co. Hwy S-24 to Senator** Wash Road or East on Hwy 95, 20 miles to Yuma Proving Grounds turnoff, left at large cannons, 7.3 miles to Senator Wash Road

Mittry Lake

Wildlife Area Boating, camping, fishing, hunting, boat launch ramp, pit toilet Highway 95 to Ave 7E North to end of pavement, 1/2 mile

Betty's Kitchen

Interpretive Area Scenic ¹/₂ mile trail describes natural and human history of the Colorado River Corridor Hwy 95 to Ave 7E North 9 miles, follow signs

Laguna Dam

Fishing Hwy 95 to Ave 7E. Travel North to gravel road

Redondo Pond

Fishing, camping, pier, boat launch ramp Hwy 95 to Ave 7E, North 3.4 miles, right on CO 6 RD, 1.5 miles. W. Co. 21st treet to Canal Road

Fortuna Pond

Fishing, overnight camping. Hwy 95 to Ave 7E, N 3.4 miles.

Colorado/Gila River Confluence Where the Colorado and Gila Rivers meet Hwy 95 to Ave 41/2 E or Pacific Ave. North - East on Levee Road

Yuma East Wetlands 3 mile hiking trail begins at Gateway Park

Gateway Park

Parking, bathrooms, showers playground, beaches, grills

West Wetlands Park

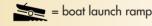
Restored wetlands, boat launch ramp, parking, restrooms, park, fishing pond, ramadas, grills, walking and equestrian trails 4th Ave to 1st St., North on 12th Ave.

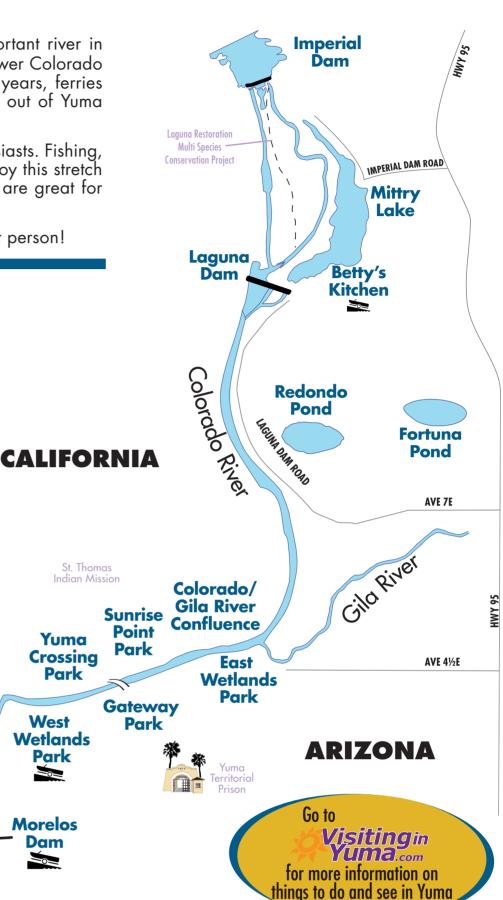
Morelos Dam

Borders California and Mexico Primitive boat launch, fishing I-8 Westbound to Alogones Road (exit 166) - South on overpass

Hunter's Hole

Environmental restoration is in development **Fishing boat and ramps** Hwy 95 to Gadsden, West on





Right on gravel Levee Road, 3.3 miles.

Canoe / Kayak the Colorado River

Yuma Parks and Recreation offers year-round, guided public and private trips down the Colorado River for groups of 10 or more.

> sign up for a scheduled trip or plan your own.

928-373-5243 www.YumaAZ.GowParksAndRec

> Hunter's Hole

Maps are not to scale.

City of Yuma



MICHELIN Ask us about inner tubes for your river float... and tires for your trailer! Ed Whitehead's Tire Country PROMISE 965 S. 4th Ave 3414 E. Hwy 80 Yuma, AZ 928.782.1868 90 928.782.4379 29889 Los Angeles Ave Wellton, AZ 928.785.8473 313 N Maricopa St Casa Grande, AZ 520.836.3135

Played All Day? Can't Make it Home? **Extend Your Holiday**

Holiday Inn 1901 E. 18th St. • Yuma (928) 782-9300





2036 S. Ave. 3E (I-8 Exit 3) (928) 726-2800

2044 S. Ave. 3E (I-8 Exit 3) (928) 317-1400

Colorado River

From Picacho State Recreation Area to Yuma

Page 3 Back Page Page 2

Senator Wash Recreation Area

A hidden treasure in the Yuma Area, Senator Wash Dam & Reservoir is a favorite of jet skiers and small boat owners. This water storage reservoir provides recreational opportunies such as fishing and camping. Whether you take a day trip to cool off with some swimming and a picnic or stay longer to fish, ski and camp, you are sure to enjoy your time here. Just up the road is another popular camping area; Squaw Lake; which offers camping as well as access to the main channel of the Colorado River.



Day use campground restrooms, showers, fire rings, boat launch ramps. Camping limited to 14 days in 28 day period

Follow directions to Senator Wash, then travel 4 miles

2- Senator Wash Dam and Reservoir Water skiing, sailing, fishing boat launch ramp, camping. Camping limited to 14 days in 28 day period

Privately owned RV park and vacation home concession on public land. store, boat docks, boat launch ramp. East on Hwy 95, 20 miles to Imperial Dam Road. Turn West, 8 Miles.

4- Arizona Backwaters

Many backwater lakes good for fishing,

Front Page

I-8 to Winterhaven exit to Imperial County S-24. North 20 miles to Ferguson Lake Road. Left on Senator Wash Road 3/4 mile east of Hwy 78.

= boat launch ramp Maps are not to scale.

swimming and kyaking/canoeing.

5- California Channel

Many channels good for fishing, swimming and kyaking/canoeing.

6- Lekans Lakes

3 backwater lakes. Boat-in only. Fishing, canoeing, kayaking.

and that is not a set

We Are Your *Year-Round* PARTS SUPERSTORE

We are ready when you need us, with our mobile service.

YUMA'S BEST!

Serving Foothills, Yuma, Andrade, Wellton, YPG, Hidden Shores, Martinez Lake, Fisher's Landing, Pruitt City, Squaw Lake & Senator Wash.

Hard-To-Find Parts In Stock

From parts to repair, we really do care!

3 Choices By Marriott. FAIRFIELD Marriott What 1801 S. Sunridge (928) 345-1800 on earth SPRINGHILL SUITES ® could Marriott 1825 E. 18[™] St. possibly (928) 783-7853 be better TownePlace SUITES ® Marriott than this?

1726 Sunridge

(928) 783-6900

ndard Tour Sea October - May

Sternwheeler

Lunch & Dinner

Cruises

Jet Boat Day Tours

uma River Tours

928-783-4400 920 Arizona Ave. • Yuma, AZ 85364 **yumarivertours.com**

Operated by RV Service Technicians f Open Monday-Saturday 9am-5pm 11274 Fortuna Road (Exit 12 on I-8) • 928-342-5816 • www.alsrv.com

Picacho State Recreation Area

Once a gold mining town with over 100 citizens, the town of Picacho is now Picacho State Recreation Area, a popular area for camping, fishing, desert exploring and river running. Picacho SRA has a group camping area, a group boat-in area, and

three individual boat-in camp areas. There are ramadas and large picnic areas as well as restroom facilities which include showers, multiple campgrounds and boat launch ramps. Picacho SRA is an excellent area for a weekend with the family or to launch your canoes for a long paddle through large backwaters. From Picacho SRA, you can boat all the way to Imperial Dam. Don't forget to watch for many birds, big horn sheep and other wildlife on the way!

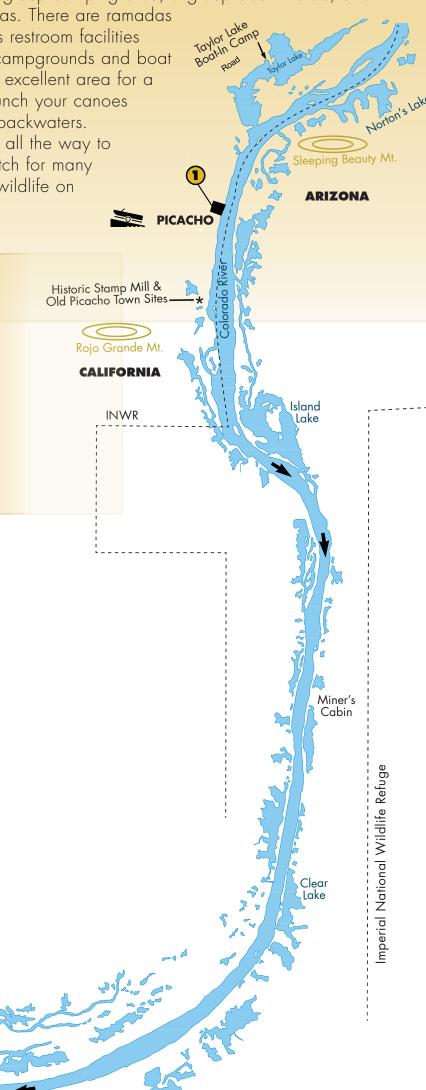
1- Picacho State Recreation Area camping, fishing, boat ramps, ramadas, restrooms, showers.
S-24 to Picacho Road, turn left.
Follow Picacho Road approximately
15 miles, stay right at the fork in road.
Turn left toward Inter-Park Road,
5 miles

or I-8W to exit 159 (Olgiby Road) 13 mi - right on Indian Pass Road 15 mi - right on Inter-Park Road

Maps are not to scale.



Yuma Sun River Recreation Map is produced locally by your friends and neighbors at Sun Media. Map components provided by California Department of Boating and Waterways and James Davey and Associates. Photos by Yuma Sun Photographers. Map design by Gaby Sigler. Send questions about camping regulations and river access to the Bureau of Land Management (BLM) at 928-317-3200.



Big Horn Sheep Burros Coyotes Bobcats Beavers Muskrats Raccoons Kit Fox

Bird Watching Migratory Flyway & Local Birds Bald Eagles White Pelican Geese & Ducks Sandhill Cranes Great Blue Herons Great Egrets Yuma Clapper Rails Osprey Shorebirds & Hawks

> Fishing Flathead Catfish Channel Catfish Largemouth Bass Smallmouth Bass Striped Bass Bluegill Redear Sunfish Tilapia Striped Mullet Carp Black Crappie Stock Rainbow Trout






Woodall's 5 Star Vacation Home Purchase • Golf Course • Equestrian Area Activities for the Family • 900 Feet of Sandy Beaches Best Parks In America • Safe FAMILY PARK Full Service Resort • Fuel • Store

> 928-539-6700 www.hiddenshores.com

Sandbar Fun

Sandbars are lots of fun but can be hazardous too! Changing water levels can hide them one day and be visible the next. To avoid sandbars, watch far ahead for 'lines' on the river and drive around them. "Follow the flow". If your boat gets really stuck on a sandbar – call 911 to send assistance. Sandbars can drop off suddenly so remember to watch children and pets. Strong currents can pull them away from shore quickly.





- 2 LOCATIONS IN YUMA - **2165 E. 16th Street 928-782-7757 13245 E. 44th Street 928-342-9000**

Boat/RV & Household Storage RV Dump Station Available



- Lasik Surgery now available in Yuma
 Eye Exams
 - Lasik evaluations at no cost
 - Evening appointments available







MARINA -

NEW HOMES & LOTS FOR SALE

(928)783-9589

MARTINEZLAKEDEVELOPMENT.COM

Martinez Lake Recreation Area

Often described as an Oasis in the Desert, the Martinez Lake Recreation Area is one of the best getaways right outside of Yuma. Boaters can launch from Fishers's Landing or Martinez Lake and head up river to Blythe or down river to Imperial Dam. Water enthusiasts will enjoy 87 miles of river, many backwater lakes, desert scenery and abundant waterfowl and wildlife. Fishing is plentiful and the views are breathtaking. Make great family memories by skiing, tubing, floating down the river with your boat or kayak or just spend a day hanging out on a sandbar.

1–Imperial National Wildlife Refuge Fishing, hiking, bird watching, photography No waterskiing or camping permitted

2-Ferguson Lake Day use area, fishing, skiing Tent camping

3–Boat In Campsite

4–Martinez Lake Resort

Boat launch, cantina, restaurant, restrooms, cabin rentals, bait shop, fishing guide services, boat and canoe rentals Hwy 95 to Martinez Lake Road

5-Fisher's Landing

Boat launch, restrooms, bar, restaurant, fuel dock, store, RV spaces, campground, boat repair shop

6-Arizona Channel

Backwaters, small lakes, no wake zone, popular for canoeists

7-Lake Martinez Military Recreation Facility

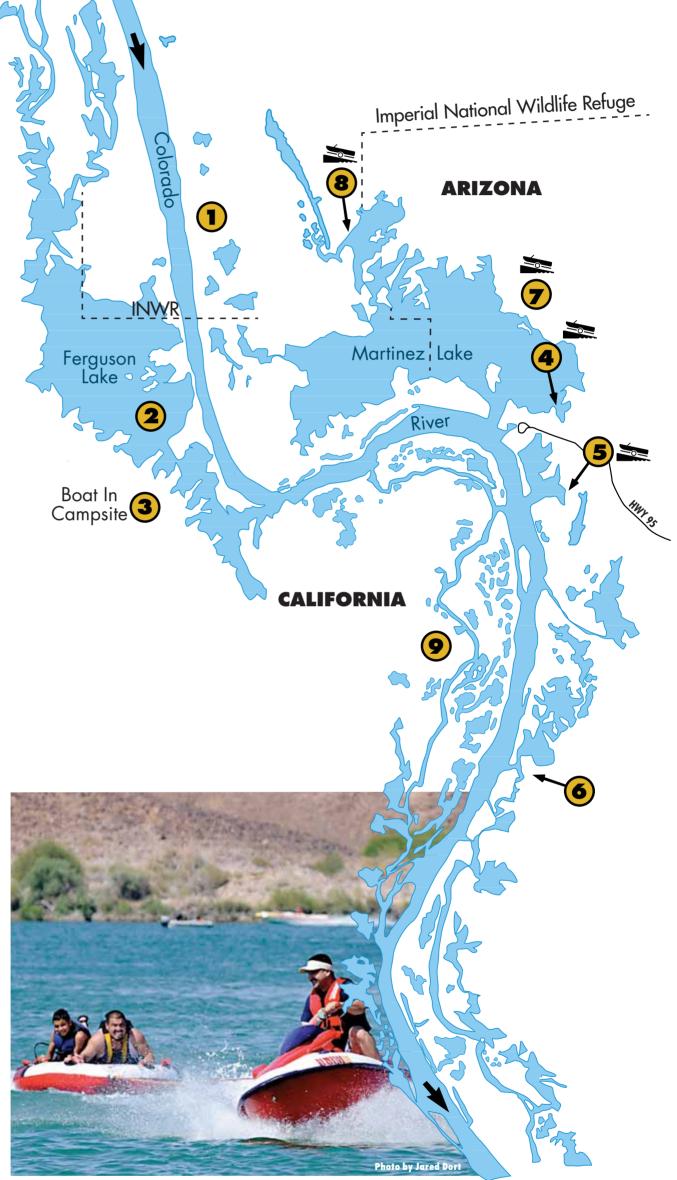
Active and retired military use area Electrical hookups, no dump, showers, playground, picnic pavilion, bbq's, boat/ canoe/kayak rental, boat launch Hwy 95, left on Martinez Lake Rd. **Right on Red Cloud Mine road for 2.5 Miles** Left onto Egret Road to campground

8–Meers Point

picnic ramadas, restroom facility, handicap accessible fishing dock, boat launch ramp and boat dock. Hwy 95, left on Martinez Lake Rd.

9- California Channel

Many channels and backwater lakes good for fishing, swimming and kyaking/canoeing.







PURCHASE Family Vacation Homes at HIDDEN SHORES

Safe Family Environment • Full Facility 5 Star Resort Located Right On The Colorado

Come Check Us Out! 928-539-6700 or www.hiddenshores.com



Always Plenty of Fun!



	PLETE MARINE RTS & SERVICE
	GREGOR BOATS
johnson'.	RY TIRAINED TO SERVICE • omcc• • Fittureds • Hencury er • force • matthet/ statkizuki
IN Y	JMA FOR 44 YEARS
Boat Trailers & Parts	"QUALITY WORK SPEAKS FOR ITSELF!"
	luma Marine 🎤
	44-2498 Service Available



VARIOUS UNIQUE FEATURES INCLUDE RIVER VIEWS, PRIVATE BOAT DOCKS, AND PRIVATE WATERFRONT.

Resident Realtors at the Lake

Pattie Tinsley, Broker (928) 329-1033

Sandy Hogarth, Associate Broker (928) 329-4807

Photo by Jared Dort

Martinez Lake is our area of expertise...